RESIDENTS MOVING IN NOW

PREMIER MIXED USE PROJECT ALONG THE DELAWARE RIVER



JOIN SPROUTS

Estimated to open 3rd Quarter 2024



RIVERMARK

NORTHERN LIBERTIES

PHILADELPHIA, PA

RETAIL SPACE AVAILABLE FOR LEASE 1,311 SF - 5,000 SF











PROPERTY INFORMATION

This new, distinctive development along the historic Delaware River, consists of residential units, a grocery store, multiple retail units, four floors of above ground residential apartments and multiple exterior amenities, including public art installation, public plaza areas and an extension of the Delaware river trail which had an estimated 340,000 users in its first year (April 2022 - April 2023).

All quality uses will be considered for the retail units, with the ability to vent.

. . .

Restaurants / other food service businesses are a preferred tenant for locations facing the Delaware River.

. . .

24,740 SF Sprouts estimated to open 2nd Quarter 2025.

. . . .

21,807 SF ground floor retail estimated to be delivered 4th quarter 2024.

. . . .

470 first class luxury apartments with extensive interior and exterior amenity packages that include stainless appliances, quartz countertops and extensive amenity package.

. . . .

Apartment occupancy moving in now!

SPACE DETAILS

North Building 8 Units Asking Rent: Please inquire Site Status:

1,244 SF - 4,212 SF

Possession:

Active redevelopment

South Duilding

South Building Retail w/ Sprouts - Jan 2024 North Building Retail - March/April 2024

South Building Sprouts 24,740 SF 2 Units

1.558 SF - 3.659 SF

Lease Type:

Long term NNN lease





RETAIL LEASING PLAN



SIGNALIZED ENTRANCE TO THE CENTER





DEMOGRAPHICS AT 1, 3 AND 5 MILE RADIUS

1 MILE RADIUS:



Total Population: 31,051

Households: 15,958

Daytime Population: 39,986

Median Age: 34.7



Average Household Income: \$156,591

Median Household Income: \$117,660

3 MILE RADIUS:



Total Population: 472,508

Households: 208,581

Daytime Population: 440,792

Median Age: 33.3



Average Household Income: \$111,412

Median Household Income: \$79,364

5 MILE RADIUS:



Total Population: 922,388

Households: 383,660

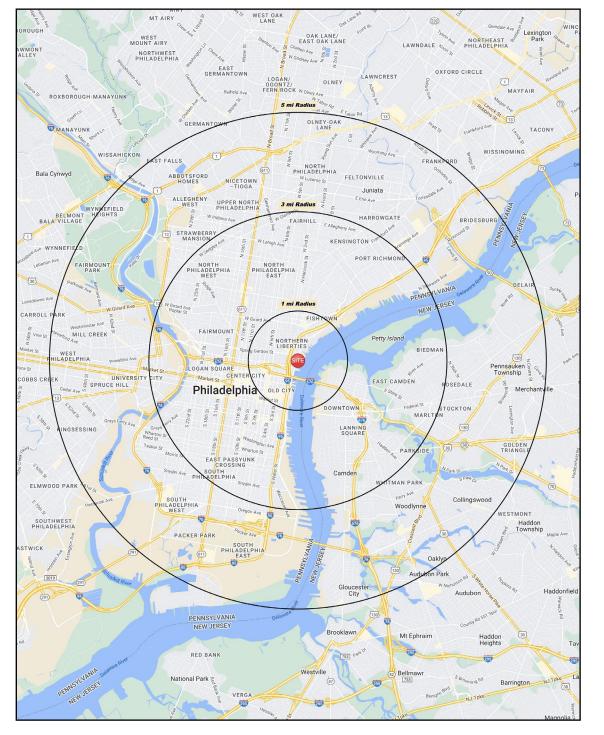
Daytime Population: 740,735

Median Age: 33.6



Average Household Income: \$94,352

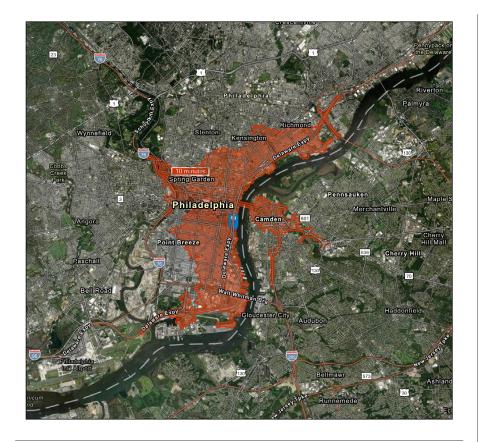
Median Household Income: \$66,726







10 MINUTE DRIVE TIME



TOTAL RETAIL SALES

EDUCATION

OWNER OCCUPIED HOME VALUE

Includes F&B

Bachelor's Degree or Higher

Average







\$4,150,907,261

60%

\$443,614

KEY FACTS

303,653

Population

35.7

Median Age

\$84,084

Median Household Income

490,442

Daytime Population

TAPESTRY SEGMENTS

Metro Renters

42.543 Households

Laptops & Lattes

15.523 Households

Fresh Ambitions

13.271 Households

Socioeconomic Traits

Well-educated consumers, many currently enrolled in college.
Willing to take risks and work long hours to get to the top of their profession.

Household Types

Over half of all households are occupied by singles, resulting in the smallest average household size among the markets, 1.67.

Typical Housing

Multi-unit Rentals

Socioeconomic Traits

Residents are predominantly single, well-educated professionals in business, finance, legal, computer, and entertainment occupations.

Household Types

Predominantly singles with low average household size of 1.87.

Typical Housing

High-Density Apartments

Socioeconomic Traits

Nearly one in four is foreign-born. Supporting large families, many earners will take on overtime work when possible.

Household Types

More single-parent than married-couple families.

Typical Housing

Multi-unit Rentals; Single Family

ANNUAL HOUSEHOLD SPENDING

\$4,631

\$2,804

\$8,265

\$333

\$7,843

Eating Out Apparel & Services

Groceries

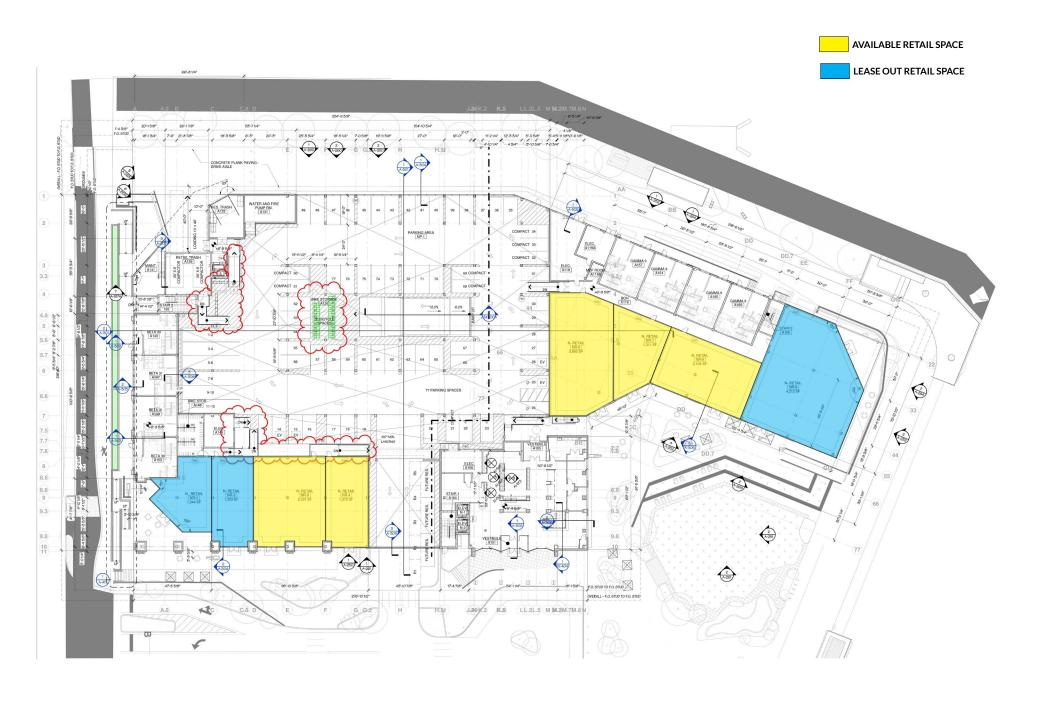
Computer & Hardware

Health Care





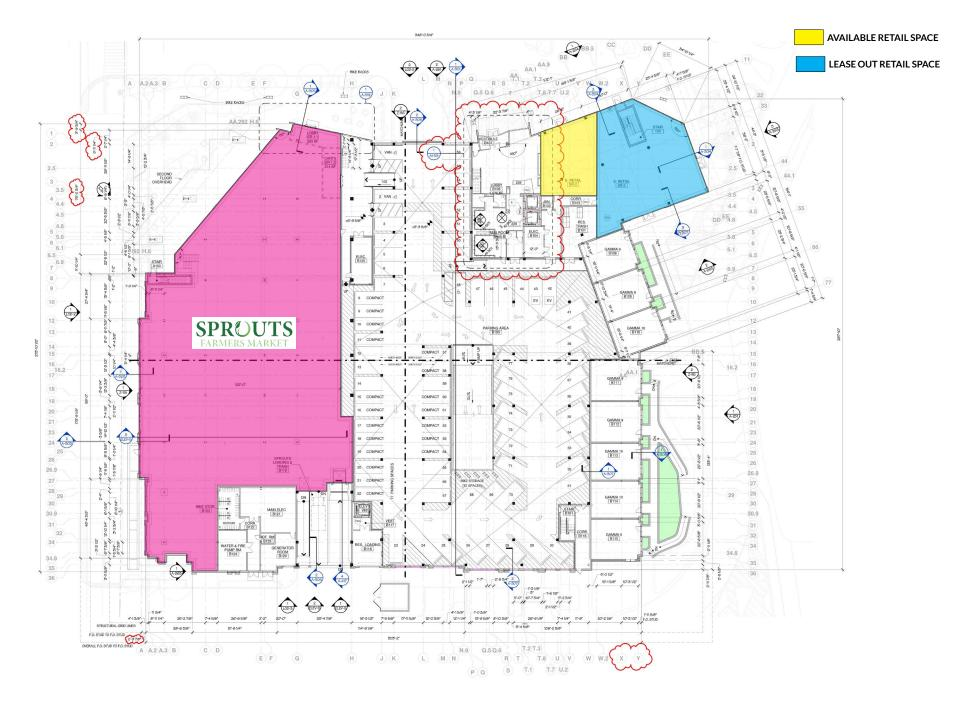
FIRST FLOOR RETAIL PLAN - NORTH BUILDING







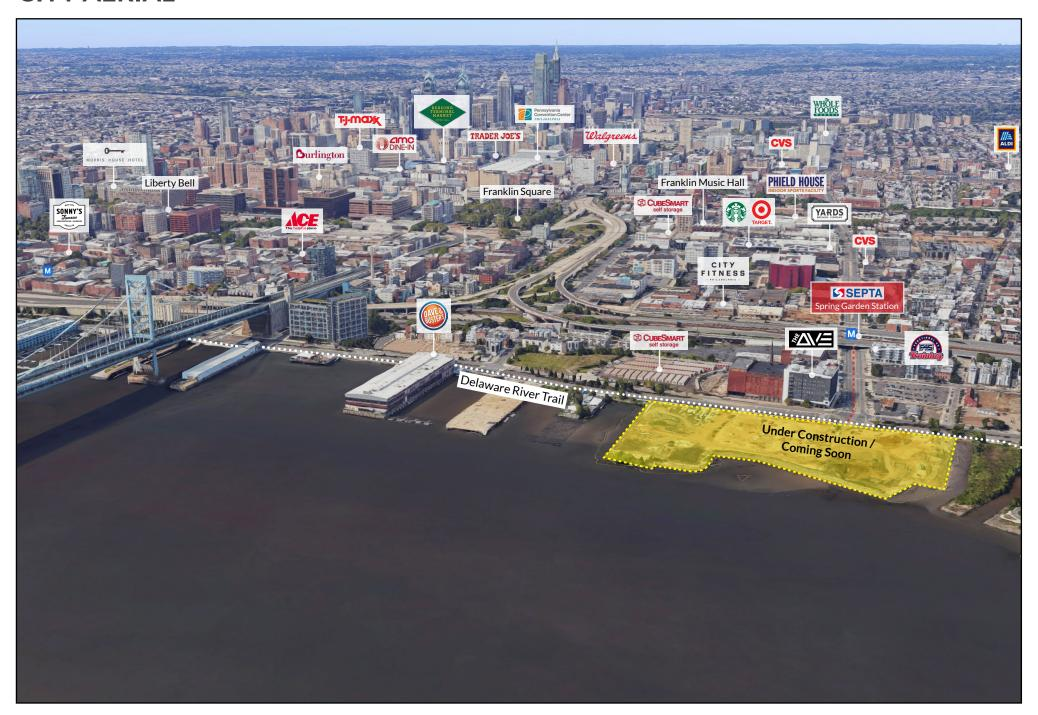
FIRST FLOOR RETAIL PLAN - SOUTH BUILDING







CITY AERIAL







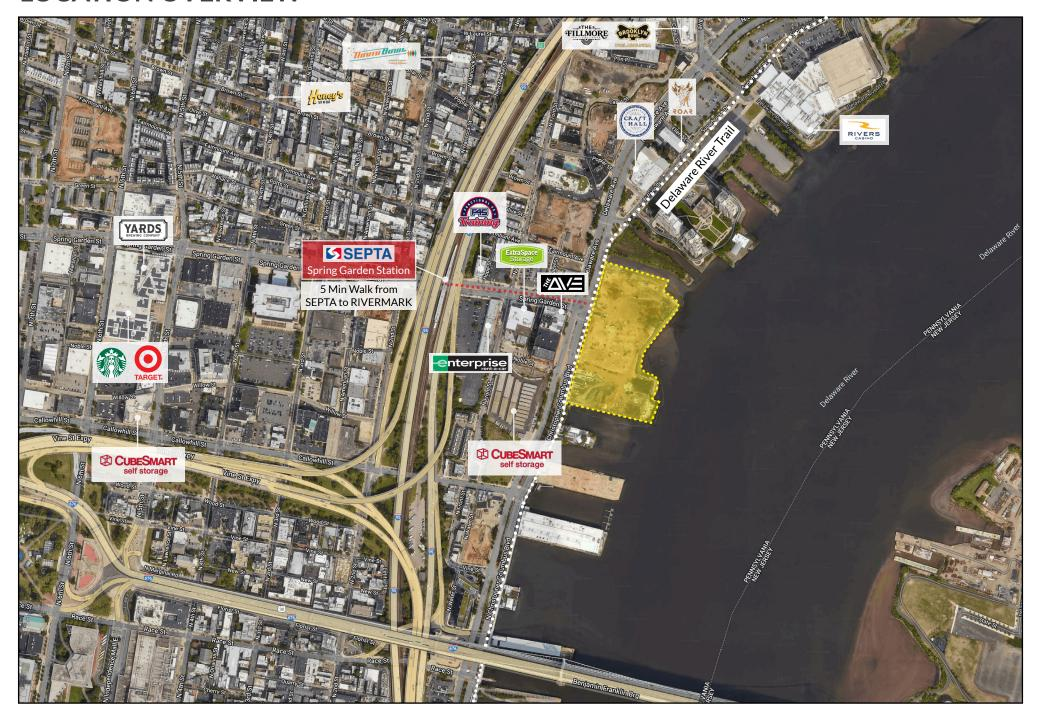
CITY AERIAL







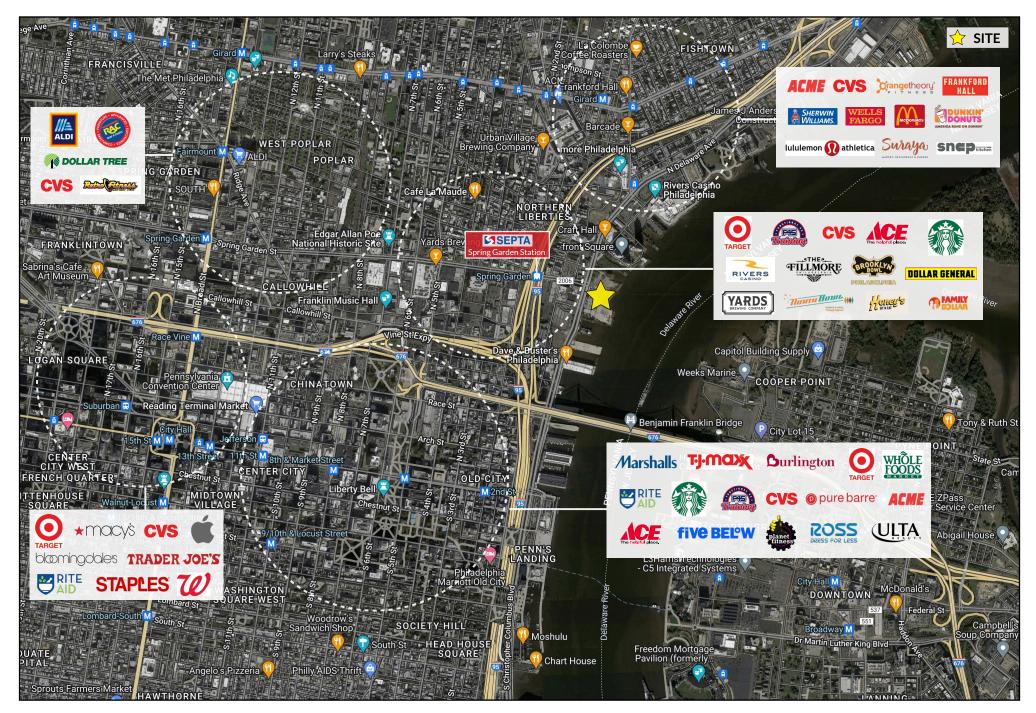
LOCATION OVERVIEW







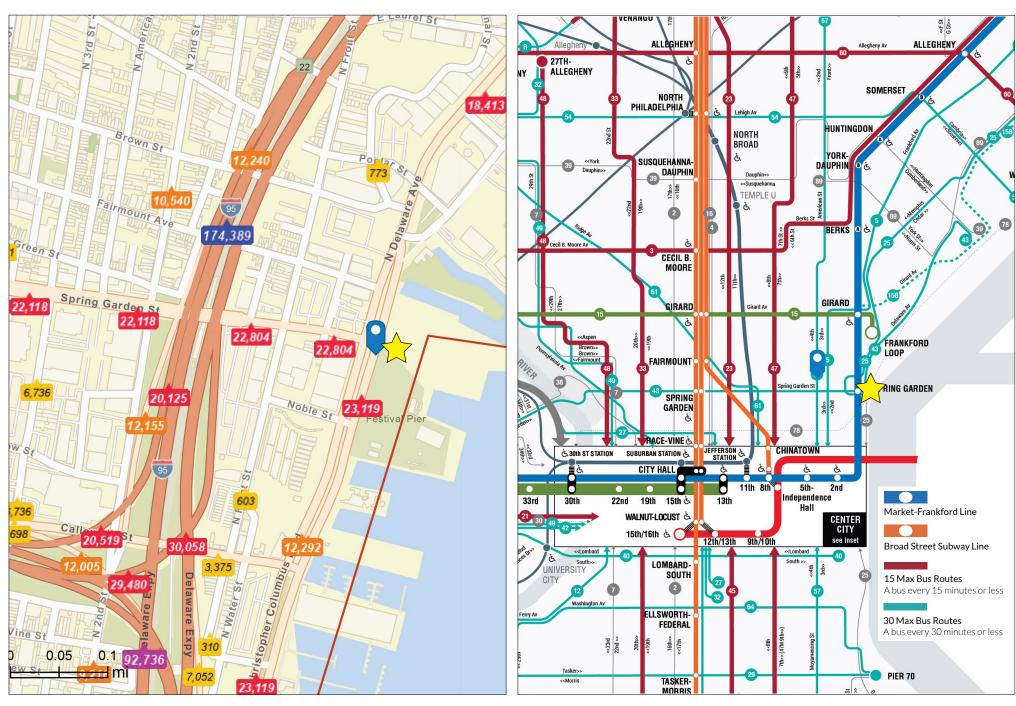
LOCAL RETAIL







TRAFFIC COUNTS & PUBLIC TRANSIT







LOCAL PROJECT: PARK AT PENN'S LANDING

Park at Penn's Landing - 11.5-acre public space that will reconnect Center City to the waterfront with a multi-use plaza arcing above the highway from Chestnut to Walnut streets. The \$329 million project also includes a new, separate bridge that lets people walk or bike from South Street to the Delaware River Trail. Lots of green space, but also a stage for concerts, a play area, and multiple cafes. Renderings also show a "flex-use" plaza that could be used by food trucks, for movie nights, roller skating, festivals, farmer's markets and more. The city is also thinking about adding interactive art in and around the park. At the park's center will be a mass timber structure that's slated to be Philly's first net-zero carbon building (meaning construction and operations are carbon-neutral). It'll house the cafe and an open-air pavilion.















RIVERMARK RENDERINGS



















CHARTER REALTY & DEVELOPMENT

Jason Hess | (610) 212-0781 | Jason@CharterRealty.com www.CharterRealty.com